Local Road Safety Program

Data-Driven Decision Making



presented to


LPESA - Fall 2021 Conference

presented by

Leo Marretta

Local Technical Assistance Program's

Local Road Safety Program



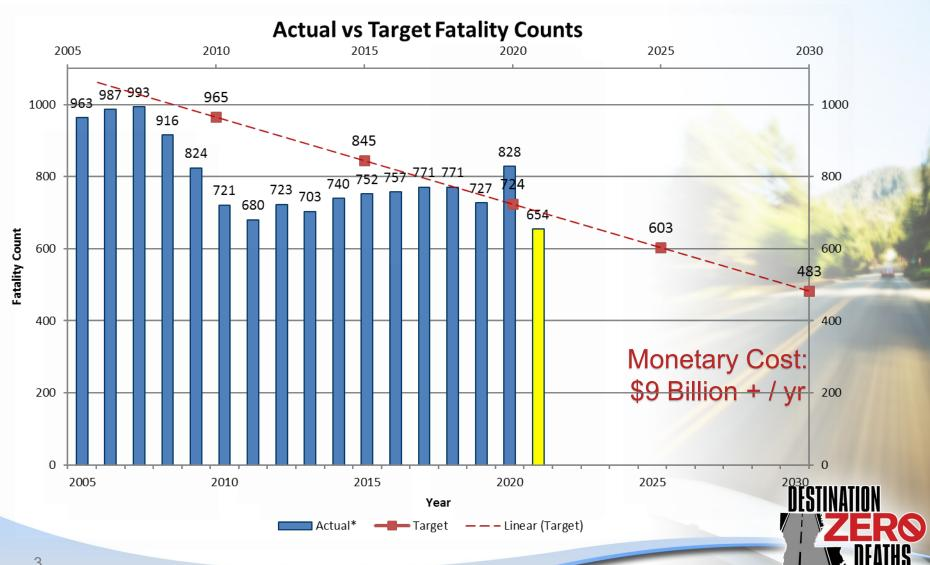
Louisiana's Strategic Highway Safety Plan

The mission of the Louisiana Strategic Highway Safety Plan (SHSP) is to reduce the <u>human and economic toll</u> on Louisiana's surface transportation system due to <u>traffic crashes</u> through <u>widespread collaboration and an integrated 4E (Engineering, Education, Enforcement, EMS) approach</u>.





SHSP Goal: Reduce Fatalities 50% by 2030



LA's Strategic Highway Safety Plan Emphasis Areas (2017)



Impaired Driving



Occupant Protection



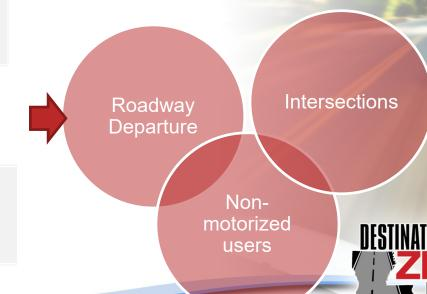
Crashes Involving Young Drivers



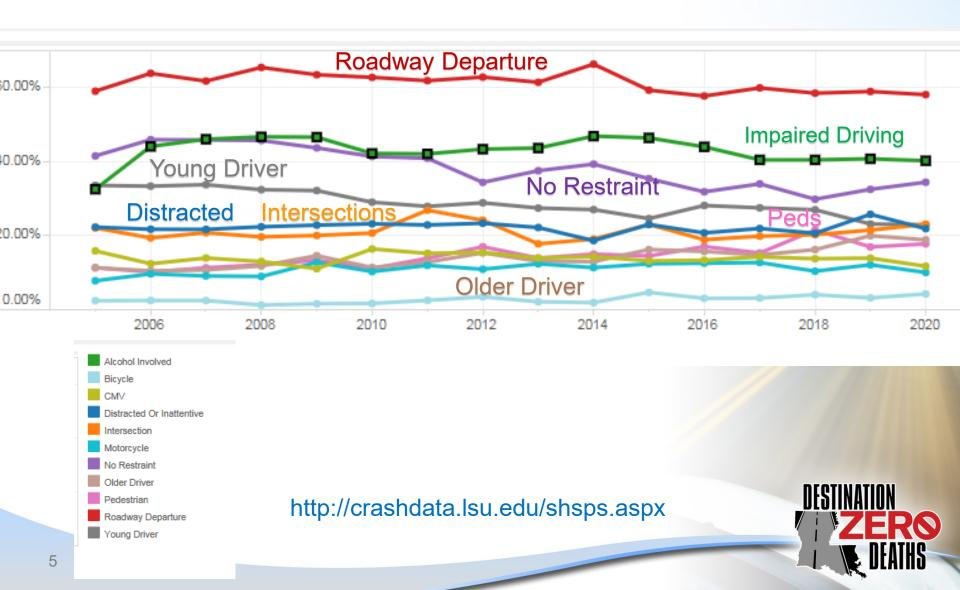
Infrastructure and Operations



Distracted Driving



Contributing Factors to Louisiana Fatalities



Safety on Locally Owned Roads

State Roads Local Roads

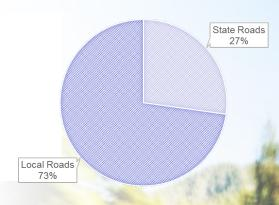


61,000 total roadway miles in Louisiana

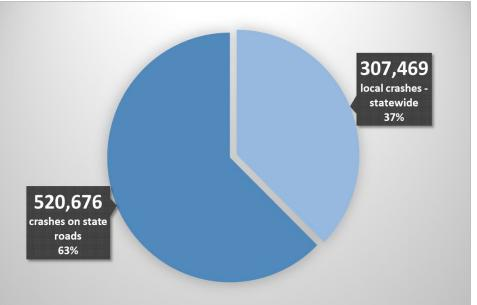
45,000 17,000


miles of local roads

miles of state roads



828,145 Crashes in Louisiana (2014 to 2018)









Local Road Safety Program (LRSP)

- Annual Budget: \$3 5 million
- Locally owned roadways only (No state roadways)
- No funding limitation, but any project over \$500,000 requires a cost-benefit analysis.
- DOTD funds 100% of eligible costs for design, construction, and construction engineering & inspection
- Call for Projects: LTAP accepts applications year-round



Roadway Delineation (retro-reflective striping, rumble strips and stripes)





Horizontal curve treatments (striping, signing, flashing warning devices, line of sight improvements)





Intersection signing, stop bars, flashing warning devices, line of sight improvements, roundabouts







FHWA Proven Safety
Countermeasures
https://safety.fhwa.dot.gov/
/provencountermeasures/

OFFICE OF SAFETY

Proven Safety Countermeasures

SPEED MANAGEMENT



Speed Safety Cameras



Variable Speed Limits



Appropriate Speed Limits for All Road Users

ROADWAY DEPARTURE



Wider Edge Lines



Enhanced Delineation for Horizontal Curves



Longitudinal Rumble Strips and Stripes on Two-Lane Roads



SafetyEdgeSM



Roadside Design Improvements at Curves



Median Barriers

INTERSECTIONS



Backplates with Retroreflective Borders



Corridor Access Management



Dedicated Left- and Right-Turn Lanes at Intersections



Reduced Left-Turn Conflict Intersections



Roundabouts



Systemic Application of Multiple Low-Cost Countermeasures at Stop-Controlled Intersections

PEDESTRIANS/BICYCLES

Yellow Change Intervals



Crosswalk Visibility Enhancements



Bicycle Lanes



Rectangular Rapid Flashing Beacons (RRFB)



Leading Pedestrian Interval



Medians and Pedestrian Refuge Islands in Urban and Suburban Areas



Pedestrian Hybrid Beacons



Road Diets (Roadway Reconfiguration)



Walkways

CROSSCUTTING



Pavement Friction Management



Lighting



Local Road Safety Plans



Road Safety Audit

11 FHWA-SA-21-082

Local Road Safety Program Applications

 Must file pre-application form found on LRSP website.

https://www.ltrc.lsu.edu/ltap/local-road-safety.html.

- Roadway owner certifies and submits application.
 LTAP and Regional Safety Coalition can help.
- Helps:
 - » If the project is identified in a Parish Safety Plan
 - » If LTAP and the Regional Safety Coalition are involved in the discussions

Local Road Safety Program Applications

Must Be:

- Consistent with SHSP emphasis areas
- Data driven corrects or improves a known safety issue
 - Over-represented fatal and severe crash history
 - Uses Crash Data Profiles, LA Crash Database or other supporting risk data analysis (RSA, HSM, etc.)
 - Identifies and addresses target roadway's type of over-represented crash categories

Local Road Safety Program Applications

Must Have:

- appropriate use of proposed countermeasures
- stakeholder commitment

Must NOT Have:

- right of way issues
- drainage issues
- utility issues



Local Road Safety Program Pre-Application Form for Roadways

- Road Information Road Name, Limits, Municipality/Parish, Owner Type
- "In Responsible Charge
- Describe the safety issue occurring at the location
- Does your Parish have a "Local Road Safety Plan"?
- If so, is this roadway included in your Parish's "Local Road Safety Plan"?
- Locally generated information
- Recent or Pending Projects at this Location
- Have there been any recent land development or traffic generators permitted within ¼ mile of this location?
- VIDEO



For more information...

Program Website

https://www.ltrc.lsu.edu/ltap/local-road-safety.html

Steve Strength

Director, LTAP (225) 767-9184 steve.strength@la.gov

Leo Marretta

LTAP LRSP Program Manager (225) 767-9122 leo.marretta@la.gov

Laura Riggs

DOTD LRSP Program Manager 225-379-1143 laura.riggs@la.gov

